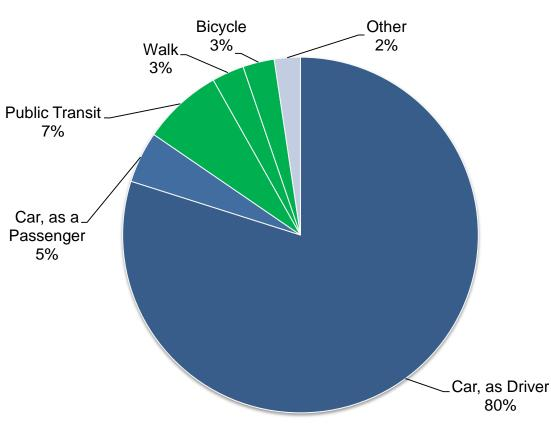
# Transportation Master Plan



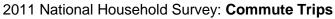




# How Do People Travel in Colwood?



- Majority of commute trips by Colwood residents (85%) are made by private vehicle, either as driver or passenger
- **7%** by transit
- 6% by active modes



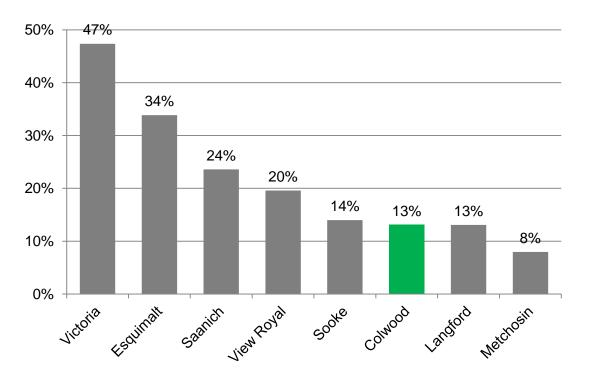






# How Do People Travel in Colwood?

#### 2011 National Household Survey: Commute Trips



Throughout the CRD:

- 13% of commute trips in Colwood are made by walking, cycling, and transit
- This is comparable trend to many other West Shore communities







### **Plan Process**

PHASE 1

- Build community
  awareness
- Identify community concerns and aspirations
- Develop a shared vision, goals and targets for transportation in Colwood

Understand existing conditions for walking, cycling, transit and automobile use

PHASE 2

 Identify issues and opportunities

٠

 Confirm what's needed to achieve goals and targets Forecast growth

PHASE 3

- Prepare travel
  projections
- Identify the gaps for each mode
- Confirm long-term plans



- Assess and prioritize
  projects
- Prepare cost estimates
- Develop phasing plan
- Create monitoring plan







### **Plan Process**

PHASE 1

- Build community
  awareness
- Identify community concerns and aspirations
- Develop a shared vision, goals and targets for transportation in Colwood
- Understand existing conditions for walking, cycling, transit and automobile use

PHASE 2

- Identify issues and opportunities
- Confirm what's needed to achieve goals and targets

Forecast growth

PHASE 3

- Prepare travel
  projections
- Identify the gaps for each mode
- Confirm long-term plans



- Assess and prioritize
  projects
- Prepare cost estimates
- Develop phasing plan
- Create monitoring plan

#### We are here









### **Plan Components**

### What will be included in the plan?

- A long-term transportation vision for Colwood
- Goals and objectives that support the vision
- Plans for each mode of transportation
- Short, medium, and long-term priorities for implementation purposes







### **Plan Components**

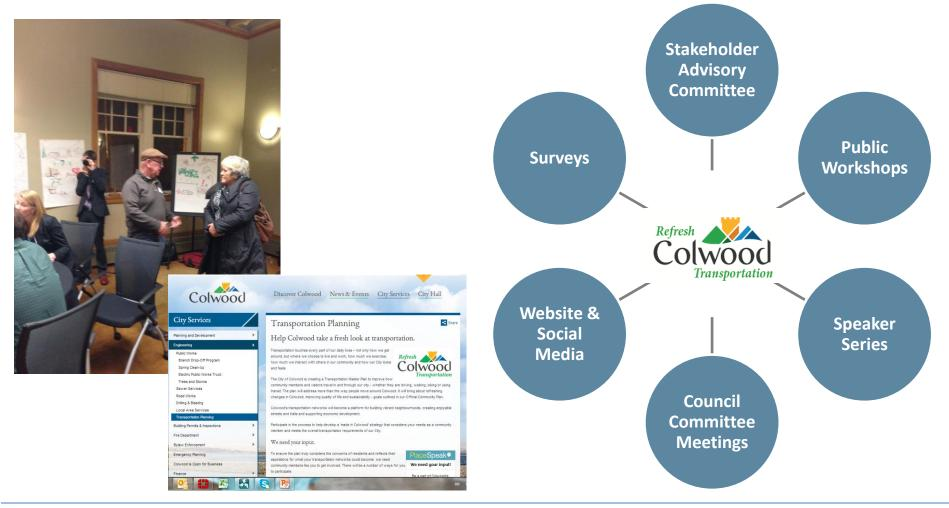








# **Communication & Engagement**

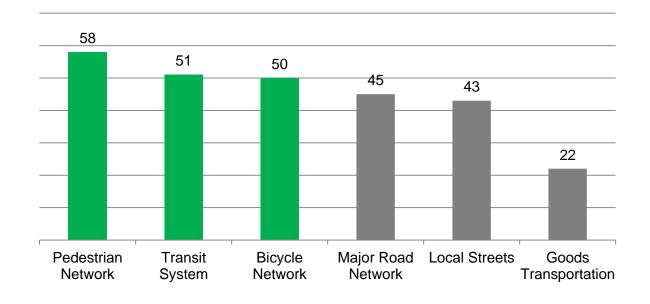








### **Transportation Priorities**



- Pedestrian network identified as the top priority
- Followed by transit and bicycle network priorities
- Goods movement not identified as high a priority

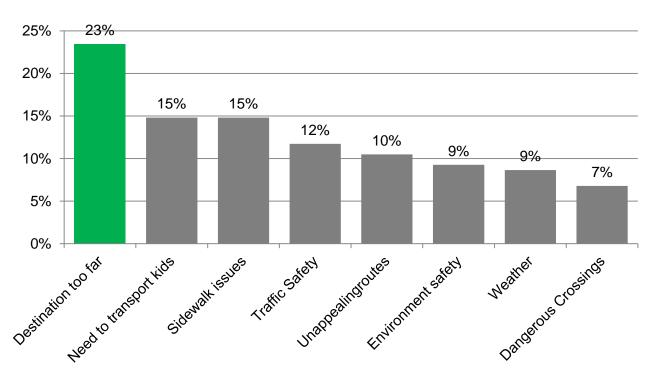






# **Barriers to Walking**

### What Factors Discourage Walking?



- Destinations located far apart seen as key deterrent to walking in Colwood
- Transporting children, and sidewalk issues/gaps identified as other main deterrents to walking

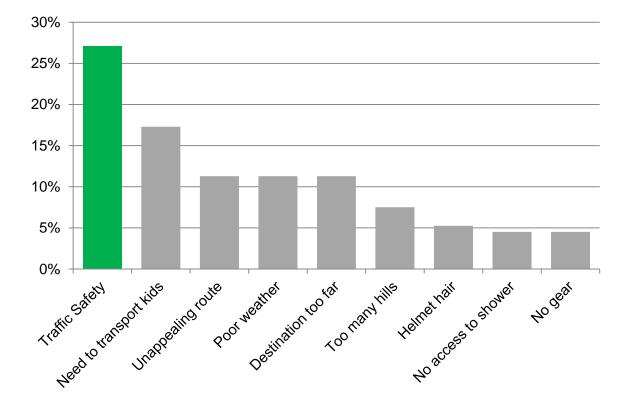






# **Barriers to Cycling**

What Factors Discourage Cycling ?



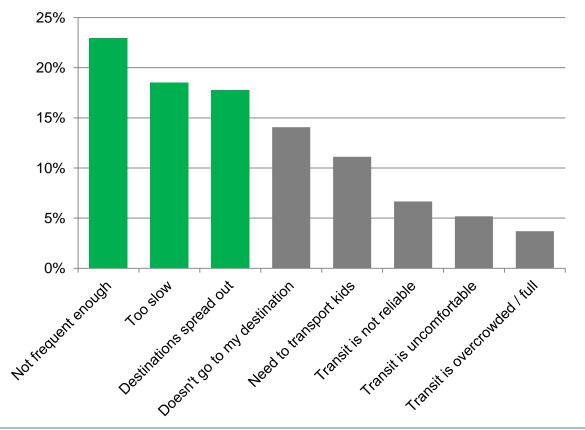
 Traffic safety (i.e. volumes and speeds) identified as the main deterrent to cycling







# **Barriers to Transit**



#### What Factors Discourage Transit?

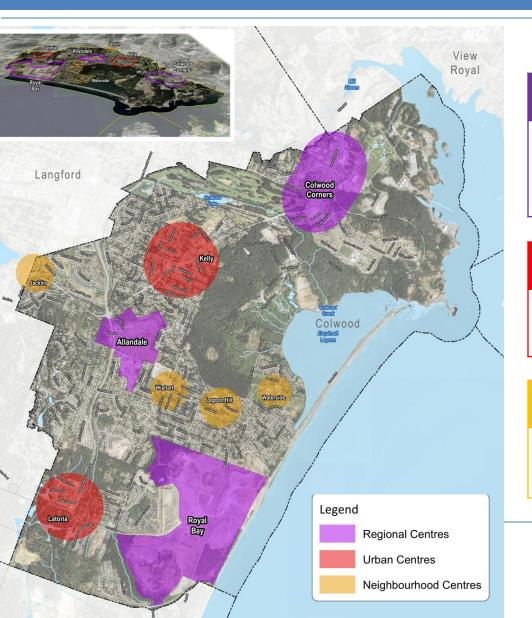
- Infrequent transit service identified as the main deterrent
- Speed of transit service not seen as competitive with other mode, and destinations are too far to make transit use attractive







## **Transportation Plan Framework**



### **Network of Centres**

#### **Regional Centres**

- Capital City Centre
- Allandale
- Royal Bay

#### **Urban Centres**

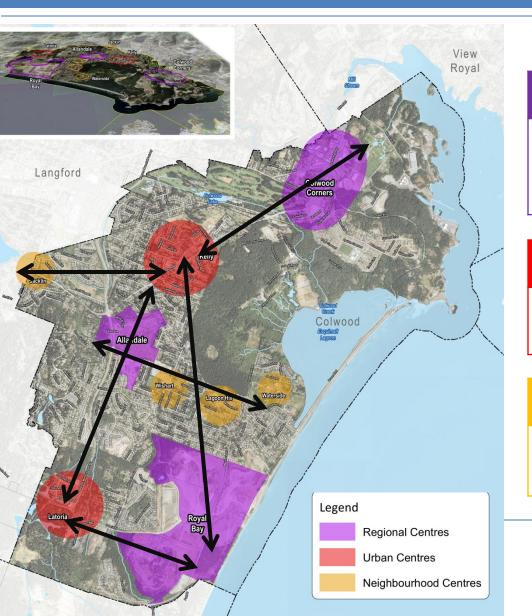
- Latoria
- Kelly

### **Neighbourhood Centres**

 Jacklin, Wishart, Lagoon Hill, Waterside



## **Transportation Plan Framework**



#### **Network of Centres**

#### **Regional Centres**

- Capital City Centre
- Allandale
- Royal Bay

#### **Urban Centres**

- Latoria
- Kelly

### **Neighbourhood Centres**

 Jacklin, Wishart, Lagoon Hill, Waterside

